Towradgi Beach Dune Vegetation Site Plan 2018



VERSION	DATE	COMMENTS	REVISED BY
0.1	February 2015		Aimee Beardsmore
0.2	August 2016	New vegetation mapping and revised actions	Elli Kircher
0.3	June 2017	Revised actions	Martine Fraser
0.4	August 2018	Updated due to adoption of Tree and Vegetation Vandalism Policy	Martine Fraser

Introduction

Council adopted a Wollongong Dune Management Strategy for the Patrolled Swimming Areas of 17 Beaches in March 2014. Management options were identified to address safety and recreational amenity issues, whilst also considering ecological values and the role of dunes in protection against coastal hazards.

Options relating to vegetation management are management of noxious and invasive weed species and management of subspecies of *Acacia longifolia* (Coastal Wattle).

This site plan will guide vegetation management works which will be undertaken by a number of parties including Council's dune crew and contractors, and Dunecare volunteers.

Vegetation Maps

Vegetation mapping was initially undertaken at Towradgi Beach on 24 July, 4 and 11 August 2014 to inform works and provide a baseline to monitor progress. The site was divided into Bays as delineated by access paths. Each Bay was divided into patches to indicate the location and abundance of weeds and native plants.

Vegetation mapping was re-done in August 2016 to update the maps to inform works given the large amount of work that has already been conducted.

Management Actions and Priorities

Actions have been prioritised taking into consideration the following factors:

- 1. The overall aim to improve sight lines for lifeguards and lifesavers, recreational amenity and site access.
- 2. Safety of those working on the site. For example, potential for cuts from old wire and broken glass and eye injury from sticks and branches.
- Suitability of actions to be undertaken by different parties. For example, some activities such as spraying and using mechanical equipment cannot be undertaken by Dunecare participants.
- 4. Severity and type of weed infestation. For example several Weeds of National Significance (WoNS) are present in the dunes. These include Chrysanthemoides monilifera subsp. rotundata (Bitou Bush), Lantana camara (Lantana), Asparagus asparagoides (Bridal Creeper), Asparagus aethiopicus (Asparagus Fern), Senecio madagascariensis (Fireweed), Anredera cordifolia (Madeira Vine) and Opuntia species (Prickly Pear).
- 5. Resources available.
- 6. Need to minimise weed reinfestation.

General Planting Guidelines

Tube stock should be planted into bare areas at a density of one plant per square metre or one or two per square metre for grasses (NSW DLWC 2001). Planting will only occur in areas where weeds or dead vegetation are removed, or where vegetation vandalism has occurred, in accordance with the Tree and Vegetation Vandalism Policy

Species to be planted should be selected from Council's adopted dune planting list as shown below (GHD 2014). The site has been divided into up to four management zones to aid selection of species for planting. Location of zones shown on the maps is indicative only. Not all zones occur at each beach.

Zone 1 - no planting

Zone 2 – species from incipient dune list can be planted

Zone 3 – species from fore-dune/ crest and incipient dune lists can be planted

Zone 4 – species from hind-dune can be planted

Where planting is to replace tree or vegetation that was subject to vandalism, Council will respond in accordance with the Tree and Vegetation Vandalism Policy, adopted by Council on 23 July 2018. This may result in species selection that varies from these guidelines.

Plant species list for dune planting – Appendix I Dune Management Strategy (GHD 2014)

For the patrolled beach management zones, Council will consider sight line requirements when selecting suitable species for planting. Note that several patrolled beaches do not have a hind dune, and in some patrolled beach management areas, tall-growing variants of subspecies of *Acacia longifolia* have created sight line problems for lifeguard/lifesavers and can exist as a monoculture.

Incipient dune

Scientific Name	Common Name
Actites megalocarpa	Coastal Sowthistle
Calystegia soldanella	
Canavalia rosea	Beach Bean
Carex pumila	Strand Sedge
Carpobrotus glaucescens	Pigface
Cynodon dactylon	Couch
Dianella congesta	Coastal Flax Lily
Ficinia nodosa	Clubrush
Melanthera biflora	
Poa billardierei	Coastal Fescue

Scientific Name	Common Name
Scaevola calendulacea	Scented Fanflower
Senecio spathulatus	
Spinifex sericeus	Spinifex
Sporobolus virginicus	Sand Couch
Tetragonia tetragonioides	Warrigal Greens, Warrigal Spinach

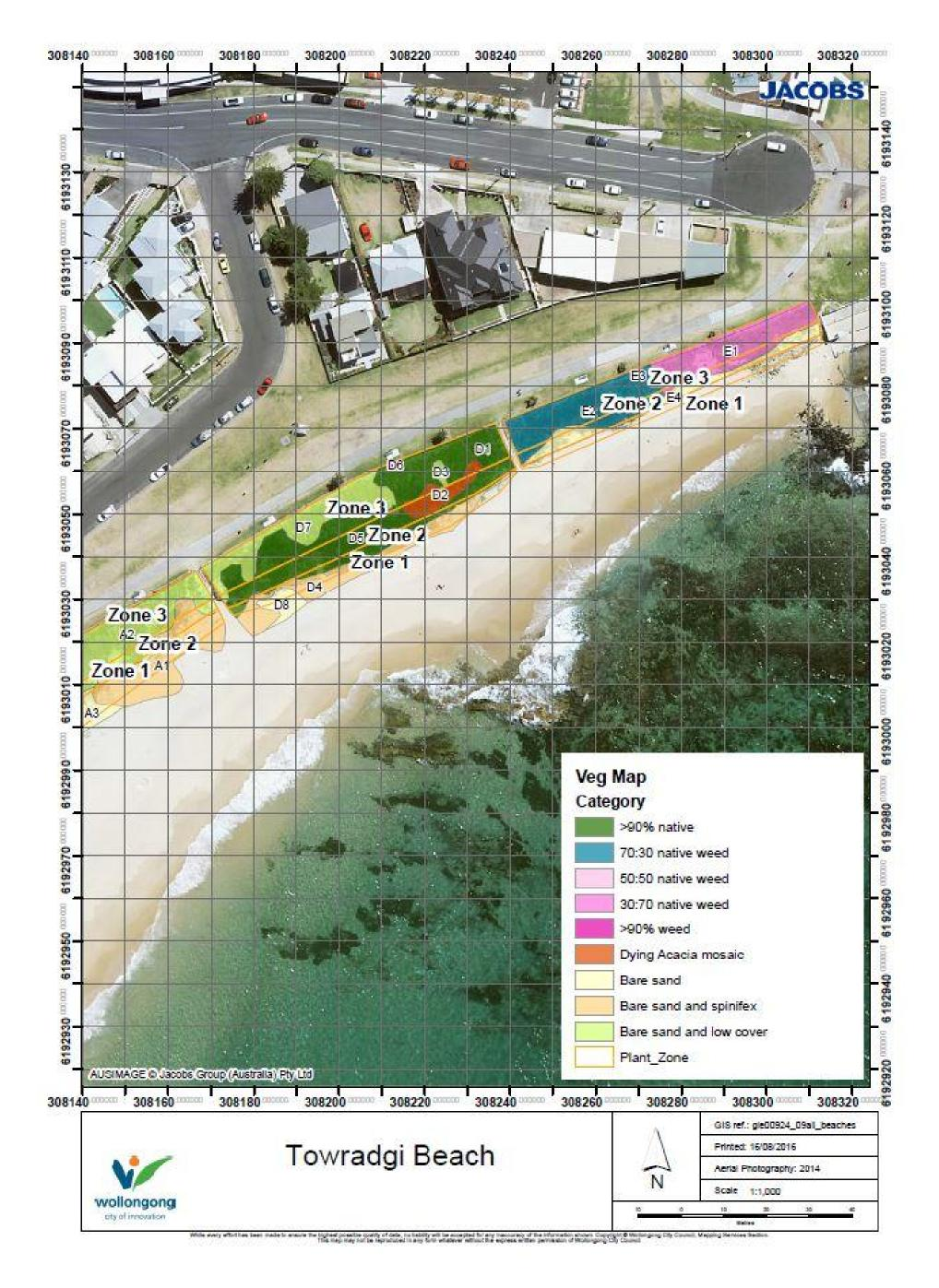
Fore-dune and Crest

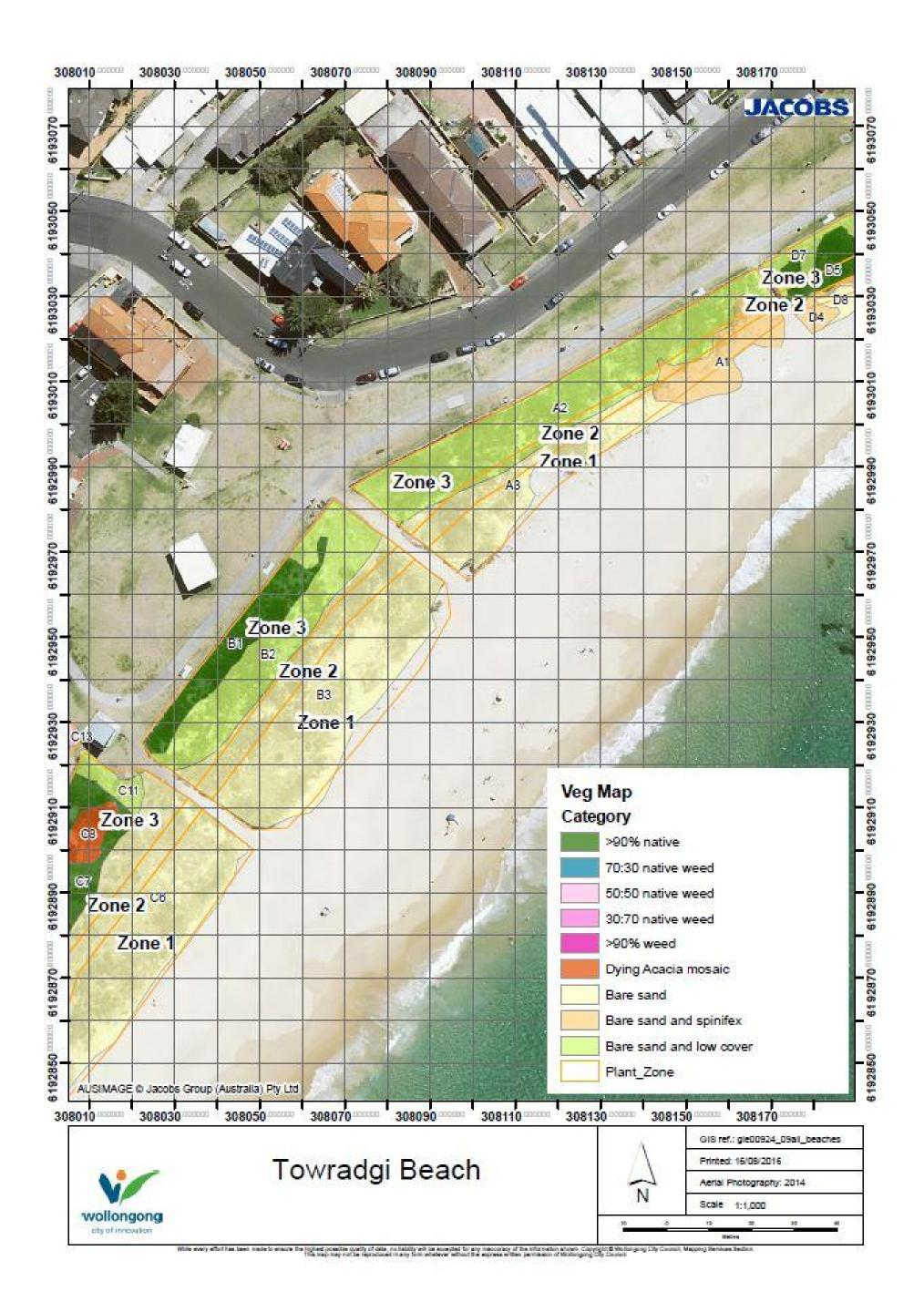
Scientific Name	Common Name
Atriplex australasica	Saltbush
Breynia oblongifolia	Coffee Bush
Cayratia clematidea	Slender Grape
Commelina cyanea	Scurvy Weed
Correa alba var. alba	White Correa
Dichondra repens	Kidney Weed
Hibbertia scandens	Golden Guinea Flower
Imperata cylindrica var. major	Blady Grass
Leucopogon parviflorus	White-beard
Lomandra longifolia	Mat Rush
Monotoca elliptica	Tree Broom-heath
Monotoca scoparia	
Myoporum boninense subsp. australe	Boobialla
Pelargonium australe	Coastal Geranium
Rhagodia candolleana subsp. candolleana	Seaberry Saltbush
Westringia fruticosa	Coastal Rosemary

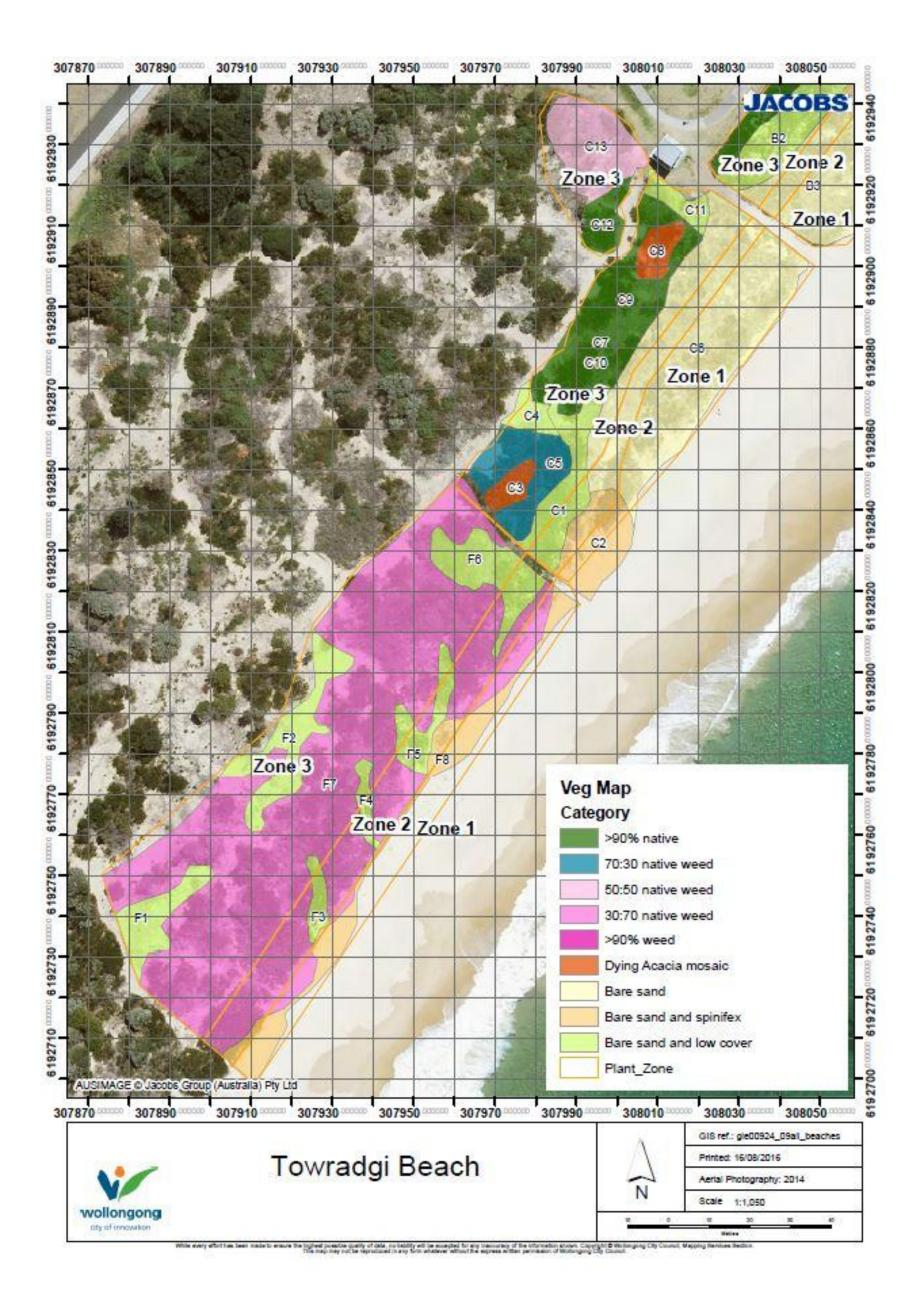
Hind-dune and creek mouths

Scientific Name	Common Name
Acronychia oblongifolia	White Aspen
Acronychia wilcoxiana	Silver Aspen
Alphitonia excelsa	Red Ash
Banksia integrifolia subsp. integrifolia	Coastal Banksia
Carex appressa	
Casuarina glauca	Swamp Oak
Celtis paniculata	Native Celtis
Clerodendrum tomentosum	Hairy Clerodendrum

Scientific Name	Common Name
Corymbia gummifera	Red Bloodwood
Crinum pedunculatum	Swamp- Lily
Desmodium brachypodum	
Dodonaea triquetra	Hop Bush
Duboisia myoporoides	Poison Corkwood
Endiandra sieberi	Corkwood
Eucalyptus botryoides	Bangalay
Eucalyptus pilularis	Blackbutt
Eucalyptus robusta	Swamp Mahogany
Eustrephus latifolius	Wombat Berry
Gahnia clarkei	Saw-sedge
Gahnia melanocarpa	Saw-sedge
Geitonoplesium cymosum	Scrambling Lily
Glochidion ferdinandi var. ferdinandi	Smooth Cheese tree
Glochidion ferdinandi var. pubens	Hairy Cheese Tree
Guioa semiglauca	
Hardenbergia violacea	False Sarsparilla
Homalanthus populifolius	Bleeding Heart
Juncus krausii subsp. australiensis	Sea Rush
Kennedia rubicunda	Running Postman
Leptospermum laevigatum	Coastal Tea-tree
Melaleuca linariifolia	Snow in Summer
Myrsine variabilis	Muttonwood
Notelaea venosa	Native Olive
Oplismenus imbecillis	Basket Grass
Pandorea pandorana subsp. pandorana	Wonga Wonga Vine
Pittosporum revolutum	Rough-fruit Pittosporum
Planchonella (Pouteria) australis	Black Apple
Poa poiformis	Coastal Tussock
Pseuderanthemum variabile	Pastel Flower
Synoum glandulosum subsp. glandulosum	Bastard Rosewood
Zoysia macrantha	Coastal Couch







Dune Vegetation Management Actions and Priorities August 2018 – Towradgi Beach

Information for mapping collected on the 24 July, 4 and 11 August 2016; and updates to actions were undertaken annually on 8 of August 2016, 19 June 2017 and 6 August 2018.

Priorities are Immediate (I), High (H), Medium (M) and Low (L). Timeframes - Immediate to start within <3 months, High 3-6 months, Medium 6-12 months, Low 12-18 months, subject to availability of resources.

Action statuses are either Ongoing, New, Complete or TBA (to be advised): Ongoing actions are actions stated in the previous dune management plan that remain relevant; New actions are newly arisen since the previous plan creation and currently relevant; Complete actions are completed since the previous plan, but may become relevant again in the future. TBA actions are relevant pending future decisions (e.g. due to threat of vandalism to plants) and funding availability.

Bay A	Actions	Priority	Patches within bay												
Status		(I,H,M,L)	1	2	3										
Ongoing	Crush/remove from site, dead and senescent Acacia longifolia subsp. sophorae	н		х											
Ongoing	Remove dead Banksia integrifolia Coastal Banksia	Н		Х											
Ongoing	Maintain new plantings in foredune area	I													
ТВА	Installation of low growing plant species in bare areas at the rear of the dunes in Zone 3 and Zone 2	L		Х	X										
Complete	Installation of Spinifex in southern part of Zone 2 following reshaping work	Н			X										
Complete	Treatment of Acetosa sagittata Turkey Rhubarb	L													
Complete	Removal of Syagrus romanzoffiana Cocos Palm	L													
Complete	Removal of Parietaria judaica Asthma Weed	L													
Complete	Treatment of Asparagus aethiopicus Asparagus Fern	L													
Complete	Removal of Lobularia maritima	L													
Complete	Remove dead Leptospermum laevigatum Teatree										1				
Bay B	Actions	Drionity	1_	2	2										
Status	Actions	Priority	1	2	3										
ТВА	Installation of low growing plant species in bare areas at the rear of the dunes in Zone 3	Н		Х											
Complete	Installation of Spinifex in Zone 2 following reshaping works	Н			Х										
Ongoing	Maintain new plantings in foredune area	I													
Ongoing	Crush down/ remove dead Acacia longifolia ssp. sophorae	Н	Х												
Complete	Remove dead branches from site														
Complete	Transplantation of some <i>Spinifex</i> and <i>Lomandra</i> from Zone 1 and Zone 2 prior to reshaping works														
Complete	Treatment of grasses around native plants	L													
Bay C Status	Actions	Priority	1	2	3	4	5	6	7	8	9	10	11	12	13
Ongoing	Crush/ remove from site dead plant material including Acacia longifolia ssp. sophorae, Banksia integrifolia and Chrysanthemoides monilifera subsp. rotundata	I			х					х	х	х			х
Ongoing	Treat mature and resprouting Acacia saligna	I													X
TBA	Installation of low growing plant species in bare areas at the rear of the dunes in Zone 3	L	Х			Х							Х		
Complete	Installation of Spinifex in Zone 2 following reshaping work	I						Х							
Ongoing	Removal of mature <i>Chrysanthemoides monilifera</i> subsp. rotundata Bitou Bush	I	Х				Х		Х		X			Х	X
Ongoing	Removal of <i>Chrysanthemoides monilifera</i> subsp. <i>rotundata</i> Bitou Bush seedlings	I	X				X		X		X			Х	X
Ongoing	Removal of Lantana camara Lantana seedlings	I												Х	
Ongoing	Treatment of Acetosa sagitatta Turkey Rhubarb	Н					X		X		X			X	X
TBA	Installation of native plants following treatment of weeds and removal of dead plants	L			X		X			x	X	х			X
Complete	Transplantation of some Spinifex, Lomandra and Actites from Zone 1 and Zone 2 prior to reshaping works (particularly Actites megalocarpa)														
Complete	Treatment of Araujia sericifera Moth Vine	L													
Complete	Trodumont of 7 tradita dononora Would Ville														
Complete	Treatment of Asparagus aethiopicus Asparagus Fern	L													

Bay D	Actions	Duinuitus	4	2	2	4	-		7				
Status	Actions	Priority	1	2	3	4	5	6	′	8			
Ongoing	Remove from site, dead and senescent Acacia longifolia subsp. sophorae	Н					Х						
ТВА	Installation of low growing plant species at the rear of the dunes in Zone 3 and Zone 2	Н		Х	Х				Х				
Ongoing	Treatment of Trachyandra divaricata Onion Weed	Н				X	X						
Ongoing	Treatment of Parietaria judaica Asthma Weed	Н							X				
Ongoing	Treatment of Asparagus aethiopicus Asparagus Fern	Н							Х				
Ongoing	Remove weeds (e.g. Ehrhata erecta and Gazania rigens) that are smothering natives	Н		Х	Х			Х	X				
TBA	Installation of low growing native plant species on the slope, as weeds are removed	L			X			Х	X				
Ongoing	Spray <i>Pennisetum clandestinum</i> Kikuyu and plant low lying natives along fenceline to prevent further spread of weedy grasses.	н						x	x				
Ongoing	Removal of <i>Brassica</i> sp.	Н		Х									
Complete	Removal of Aloe maculata	L							Х				
Bay E Status	Actions	Priority	1	2	3	4							
Ongoing	Remove weeds where they are smothering natives (e.g. Gazania rigens, Ehrhata erecta, Pennisetum clandestinum, Hydrocotyle bonariensis)	н	x	х	x								
ТВА	Plant low lying natives in bare patches following weed removal in zones 2 and 3	L	х	Х	X								
Bay F Status	Actions	Priority	1	2	3	4	5	6	7	8			
Ongoing	Treatment of <i>Chrysanthemoides monilifera</i> ssp. <i>rotundata</i> Bitou Bush	I				Х	Х	Х	Х	Х			
Ongoing	Treatment of Lantana camara	Н						Х	Χ				
TBA	Installation of a diversity of appropriate native plant species in bare areas of zones 2 and 3	L	Х	х	Х	Х	Х	х					
TBA	Installation of a diversity of appropriate native plant species following removal of weeds in zones 2 and 3	L	X	х	X	х	Х	х	х				

General actions across the whole site

Status	Actions	Priority (I, H, M, L)
Ongoing	Remove new seedling growth in bare sand areas to ensure no new plant growth in Zone 1	Н
Ongoing	Litter removal	1
Ongoing	Removal of annual weeds, eg, Solanum sp., Bidens pilosa, Conyza sp.	н
Ongoing	Removal of Ammophila arenaria Marram Grass	Н
Ongoing	Treatment of weed grasses eg. Ehrharta erecta around native plants	н
Ongoing	Management of regenerating taller growing native plants	М
Complete	Removal of old fence wire	L

References

GHD (2014) Wollongong Dune Management Strategy for the Patrolled Swimming Areas of 17 Beaches. Adopted by Wollongong City Council March 2014.

NSW Department of Land and Water Conservation (2001), Coastal Dune Management: A Manual of Coastal Dune Management and Rehabilitation Techniques, Coastal Unit, DLWC, Newcastle.